

Interoffice Memorandum

File No.: A18-25 Meeting Date: May 15th, 2025

To:	Robin Shugan, Intermediate Development Planner
From:	Taylor Boyle, Project Manager, Development Engineering
RE:	PDS Engineering Comments for Committee of Adjustment
Address:	247 Ridge Road N

Purpose and Effect:

The purpose and effect of this application is to reduce the minimum parallel parking space width and the minimum residential open space adjacent to Unit 1 to facilitate development of a mixed-use building.

Details of Minor Variance Application:

The Applicant is requesting the following variance to Section 6.20(J)(i) and 18.3(e) of the Town of Fort Erie's Comprehensive Zoning By-law 129-1990, as amended:

- 1. To permit a reduced minimum parallel parking space width of 2.7 meters whereas 3.0 meters is required.
- 2. To permit a reduced minimum residential open space adjacent to Unit 1 of 5.4 square meters whereas 10 square meters is required.

MUNICIPAL SERVICES

Watermain:	<u>Ridge Road N</u> 300mm dia. PVC (TOFE)	<u>Disher Street</u> 150mm dia. PVC (TOFE)		
	, , , , , , , , , , , , , , , , , , ,	х, , , , , , , , , , , , , , , , , , ,		
Sanitary Sewer:	200mm dia. PVC (TOFE)	200mm dia. AC (TOFE)		
Storm Sewer:	900mm dia. CONC (TOFE)	525mm dia. CONC (TOFE)		

<u>ROADS</u>

<u>Ridge Road North</u> is designated as an Arterial Road as per the Town's current Official Plan, with a designated right-of-way width of 23m. Development Engineering Staff will not be requiring a road widening as part of this Minor Variance Application.

<u>Disher Street</u> is designated as a Local Road as per the Town's current Official Plan, with a designated right-of-way width of 20m. Development Engineering Staff will not be requiring a road widening as part of this Minor Variance Application.

Town of Fort Erie Development Engineering Staff have reviewed the above noted application and supporting documentation to address the technical concerns regarding the submitted minor variance application.

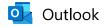
Development Engineering Staff offer the following comments:

Development Engineering Staff have no comments for the proposed minor variance application.

Development Engineering Staff offer the following conditions:

- Development Engineering staff have no conditions for the proposed Minor Variance Application.
- Prepared by: Taylor Boyle, C. Tech., rcsi Project Manager, Development Engineering
- c. Mark Iamarino, PBBS Keegan Gennings, PBBS Jordan Frost, IS Jessica Goodings, Fire Services

FILE NO: A18-25		MUNICIPAL ADDRI	ESS: 247 RIDGE F	ROAD NORTH
PREVIOUS ZONING AMENDMENTS?				
ZONING: Core Mixed Use 4 (CMU4)				
NFILL? YES / NO (NO)	PERMITTED	Proposed	Compliance	NOTES:
DWELLING:	Mixed Use	Mixed Use	YES	
MIN. LOT FRONTAGE	0 m	Approx. 16.2 m	YES	
MIN. LOT AREA	0 sq. m.	1165.56 sq m	YES	
MIN. FRONT YARD SETBACK	0 m	0.23 m	YES YES	
MIN. INT. SYSB	0m, except the minimum side yard abutting a residential zone shall be 2.5m	0.29 m to South	TES	
MIN. EXT SYSB	0 m	0 m	YES	
MIN. REAR YARD SETBACK	4.5m except the minimum rear yard abutting a residential zone shall be 10m	4.95 m	YES	
MAX. BLDG HEIGHT	i) 3 storeys ii) 12m	3 Storeys/ 11.46 m	YES	
MIN. DRIVEWAY WIDTH/DEPTH	6.0 m	6.0 m	YES	
MIN. # PARKING SPACES	0 for commercial and 1 space per unit. As such for 18 units 18x1=18 spaces are required	units including 1	YES	
	Tox T= To spaces are required	accessible parking		
PARKING SPACE DIMENSION 6.20.J.(i)	Width 3.0 m x Length 6.0 m and Parallel Paking - Width 3.0 m x Length 6.5 m (Obstructed)	90 Degree - 3.0 m x6.0 m and Parallel - 2.7 m x 6.5 m		Zoning relief is requested for the parking space dimension of the parallel parking space from 3.0m 6.5 m to 2.7 m x 6.5 m (Section 6.20 (j)
RES. OPEN SPACE	of 18.5 sq. m. of open area or			Zoning relief is requested for the residential open space for a private balcor to 5.4 sq m. The minimun required open space is 10.5 sq m for a balcony. (Section 18.3 e)
PARKING AREA LOCATION SECTION 6.20 (I)	3.0 m from street line	0.0 m	NO. Zoning relief is required	Zoning relief is not requested. Please add thi to the application.
MAXIMUM GROUND FLOOR AREA RESIDENTIAL COMPONENT IS PERMITTED	49%	<49%	YES	
ACCESS BLDG (Section 6.1) :				
FRONT YARD	No accessory structure permitted			
REAR YARD	1.0 m			
INT. SYSB	1.0 m			
EXT SYSB	Required yard, 6.0 m for a detached garage/carport			
BLDG HEIGHT	1 storey/4.5m			
LOT COVERAGE (10%)	10%			
OTHER:				
	1	1	1	<u> </u>



Minor Variance File A18/25 247 Ridge Road North, Fort Erie

From Nadean Reichelt <NReichelt@forterie.ca>

Date Thu 4/24/2025 5:52 PM

To Carleigh Ricci <CRicci@forterie.ca>

Building department has no comments.

Respectfully,

Nadean Reichelt C.B.C.O, A.Sc.T., C.P.S.O. Deputy Chief Building Official Town of Fort Erie nreichelt@forterie.ca 905-871-1600 x-2523

From: Carleigh Ricci

Sent: Monday, April 14, 2025 4:21 PM

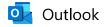
To: Keegan Gennings; Nadean Reichelt; Taylor Boyle; Jordan Frost; Robert Judd; Yashesh Gandhi; Edward Terry; Aaron Hair; Breanna Antonio; Kimberlyn Smith; Elizabeth Latif; Kathryn Strachan; Jessica Abrahamse; Zachary George; Anamika Dilwaria; Mark Iamarino; Devon Morton; Robin Shugan; Daryl Vander Veen; Mohammad Kamruzzaman; Helie Upadhyay; Jessica Goodings; Christopher Smith; Mark Schmitt; Jayne Nahachewsky; Philip Riley; Abdul Malik; Troy Davidson; Sean Hutton; Darren Kearns; Abby LaForme; andrew.carrigan@canadapost.postescanada.ca; doug.crown@cogeco.com; Mike.embleton; rowcentre@bell.ca; planninganddevelopment@bell.ca; newdevelopment@rci.rogers.com; municipalnotices@enbridge.com; caitlin.goodale@niagararegion.ca; devon.haluka@niagararegion.ca; devtplanningapplications@niagararegion.ca; susan.dunsmore@niagararegion.ca; Escobar, Valentina; Kartiki Sharma; planninginfo@npca.ca; pleithwood@npca.ca; ppearson@npca.ca; smastroianni@npca.ca; tlennard@npca.ca; Rachel Adamsky; Mustafa, Sheraz; janet.sperling@ontario.ca; jennifer.olah@ontario.ca; matthew.prestinaci@ontario.ca; neave.constantine@ontario.ca; Ali, Usama (MTO); real_estatecanada@cpr.ca; planning@dsbn.org; planning@ncdsb.com

Subject: Request for Comments - Committee of Adjustment Hearing - May 15, 2025

Dear Reviewer,

The Town of Fort Erie is requesting your comments related to the following Committee of Adjustment matters. Submission materials may be accessed virtually, by selecting the link below.

May 15 Circulation



May COA Comments

From Zachary George <ZGeorge@forterie.ca>

- Date Tue 4/29/2025 3:27 PM
- To Carleigh Ricci <CRicci@forterie.ca>

0-5866 Neva

The subject property is located within the Town's Urban Boundary but is not within Natural Heritage system. There are no Natural Heritage features present. The lands are subject to the Town's tree By-law 33-2024. If any trees over 30 cm DBH are proposed to be removed from the lands, the subsequent removal application must be accompanied by a Tree Protection Plan, an Arborist report (ISA Certified Arborist or per the Town's definition in the By-law) and a Landscape Plan (OALA in good standing).

Town staff request a Tree Protection Plan as it is unclear as to whether trees will be required to be removed or if there are tree roots that may be impacted by construction that may need protection from Tree Protection Fencing.

Conditions:

- 1. That the owner/applicant submit a Tree Preservation Plan prepared by a qualified arborist in accordance with the Town's (Tree) By-law No. 33-2024, as amended, to the satisfaction of the Town.
- 2. That the owner/applicant submit a Landscape Plan prepared by a qualified person, OALA in good standing or equivalent, demonstrating the re-planting using compensation ratios per Table B.1 of (Tree) By-law No. 33-2024, or payment of cash-in-lieu at the prevailing rate, to the satisfaction of the Town.

Per the Council Approved 2025 Consolidated Schedule of Fees, the following fees will apply to this application:

Tree Protection Plan Review Fee - \$500 and any compensation requirements per Table B-1 of By-law 33-2024.

393 Oakwood

The subject property is located within the Town's Urban Boundary but is not within Natural Heritage system. There are no Natural Heritage features present. The lands are subject to the Town's tree By-law 33-2024. If any trees over 30 cm DBH are proposed to be removed from the lands, the subsequent removal application must be accompanied by a Tree Protection Plan, an Arborist report (ISA Certified Arborist or per the Town's definition in the By-law) and a Landscape Plan (OALA in good standing).

Based on the drawing provided by the applicant it appears that the proposed work does not require tree removal, nor are there any effected trees on site.

532 Ridgeway

The subject property is located within the Town's Urban Boundary but is not within Natural Heritage system. There are no Natural Heritage features present. The lands are subject to the Town's tree By-law 33-2024. If any trees over 30 cm DBH are proposed to be removed from the lands, the subsequent removal application must be accompanied by a Tree Protection Plan, an Arborist report (ISA Certified Arborist or per the Town's definition in the By-law) and a Landscape Plan (OALA in good standing).

Town staff request a Tree Protection Plan as it is unclear as to whether trees will be required to be removed or if there are tree roots that may be impacted by construction that may need protection from Tree Protection Fencing.

Conditions:

- 1. That the owner/applicant submit a Tree Preservation Plan prepared by a qualified arborist in accordance with the Town's (Tree) By-law No. 33-2024, as amended, to the satisfaction of the Town.
- 2. That the owner/applicant submit a Landscape Plan prepared by a qualified person, OALA in good standing or equivalent, demonstrating the re-planting using compensation ratios per Table B.1 of (Tree) By-law No. 33-2024, or payment of cash-in-lieu at the prevailing rate, to the satisfaction of the Town.

Per the Council Approved 2025 Consolidated Schedule of Fees, the following fees will apply to this application:

Tree Protection Plan Review Fee - \$500 and any compensation requirements per Table B-1 of By-law 33-2024.

<u>913 Centralia</u>

The subject property is not located within the Town's Urban Boundary and is not within Natural Heritage system. There are no Natural Heritage features present. The Town's tree bylaw does not apply to this property. There are no further environmental comments.

179 Garrison

The subject property is located within the Town's Urban Boundary but is not within Natural Heritage system. There are no Natural Heritage features present. The lands are subject to the Town's tree By-law 33-2024. If any trees over 30 cm DBH are proposed to be removed from the lands, the subsequent removal application must be accompanied by a Tree Protection Plan, an Arborist report (ISA Certified Arborist or per the Town's definition in the By-law) and a Landscape Plan (OALA in good standing).

Town staff request a Tree Protection Plan as it is unclear as to whether the 3 trees at the northern end of the property will be required to be removed or if there are tree roots that may be impacted by construction that may need protection from Tree Protection Fencing.

Conditions:

- 1. That the owner/applicant submit a Tree Preservation Plan prepared by a qualified arborist in accordance with the Town's (Tree) By-law No. 33-2024, as amended, to the satisfaction of the Town.
- 2. That the owner/applicant submit a Landscape Plan prepared by a qualified person, OALA in good standing or equivalent, demonstrating the re-planting using compensation ratios per Table B.1 of (Tree) By-law No. 33-2024, or payment of cash-in-lieu at the prevailing rate, to the satisfaction of the Town.

Per the Council Approved 2025 Consolidated Schedule of Fees, the following fees will apply to this application:

Tree Protection Plan Review Fee - \$500 and any compensation requirements per Table B-1 of By-law 33-2024.

247 Ridge Road North

The subject property is located within the Town's Urban Boundary but is not within Natural Heritage system. There are no Natural Heritage features present. The lands are subject to the Town's tree By-law 33-2024. If any trees over 30 cm DBH are proposed to be removed from the lands, the subsequent removal application must be accompanied by a Tree Protection Plan, an Arborist report (ISA Certified Arborist or per the Town's definition in the By-law) and a Landscape Plan (OALA in good standing).

Town staff request a Tree Protection Plan as it is unclear as to whether trees will be required to be removed or if there are tree roots that may be impacted by construction that may need protection from Tree Protection Fencing.

Conditions:

- 1. That the owner/applicant submit a Tree Preservation Plan prepared by a qualified arborist in accordance with the Town's (Tree) By-law No. 33-2024, as amended, to the satisfaction of the Town.
- 2. That the owner/applicant submit a Landscape Plan prepared by a qualified person, OALA in good standing or equivalent, demonstrating the re-planting using compensation ratios per Table B.1 of (Tree) By-law No. 33-2024, or payment of cash-in-lieu at the prevailing rate, to the satisfaction of the Town.

Per the Council Approved 2025 Consolidated Schedule of Fees, the following fees will apply to this application:

Tree Protection Plan Review Fee - \$500 and any compensation requirements per Table B-1 of By-law 33-2024.

1011 Gilmore

The subject property is located within the Town's Urban Boundary. There are Natural Heritage features present, including a Provincially Significant Wetland in the eastern portion of the lands and an unevaluated wetland that was identified in an Environmental Impact Study prepared by Ecological and Environmental Solutions (2019). The proposed severance does not cross through either wetland and is located over 120m from each identified wetland. At the time the Environmental Impact Study was completed the Ecological Land Classification identified a Mineral Deciduous Woodland and a Mineral Deciduous Thicket, however since the time the EIS was completed there were several trees removed, (with permission from the Town of Fort Erie) and the land classification would no longer meet the definition of a Mineral Deciduous Woodland. As such, environmental planning staff have no objections to the proposed severance.

The lands are subject to the Town's tree By-law 33-2024. If any trees over 10cm DBH are proposed to be removed from the lands, the subsequent removal application must be accompanied by a Tree Protection Plan, an Arborist report (ISA Certified Arborist or per the Town's definition in the By-law) and a Landscape Plan (OALA in good standing).

Town staff request a Tree Protection Plan as it is unclear as to whether trees will be required to be removed or if there are tree roots that may be impacted by construction that may need protection from Tree Protection Fencing.

Conditions:

- 1. That the owner/applicant submit a Tree Preservation Plan prepared by a qualified arborist in accordance with the Town's (Tree) By-law No. 33-2024, as amended, to the satisfaction of the Town.
- 2. That the owner/applicant submit a Landscape Plan prepared by a qualified person, OALA in good standing or equivalent, demonstrating the re-planting using compensation ratios per Table B.1 of (Tree) By-law No. 33-2024, or payment of cash-in-lieu at the prevailing rate, to the satisfaction of the Town.
- 3. That the Applicant/Owner make payment in the amount of \$1000.00 to the Town of Fort Erie for a boulevard street tree. The Tree will be placed on the road allowance frontage if it is practical to do so, otherwise the tree will be planted elsewhere in the Town to enhance the Tree Canopy Cover.

Per the Council Approved 2025 Consolidated Schedule of Fees, the following fees will apply to this application:

Tree Protection Plan Review Fee - \$500 and any compensation requirements per Table B-1 of By-law 33-2024.


Zach George Junior Environmental Planner

Town of Fort Erie

Planning and Development Services 1 Municipal Centre Drive, Fort Erie, ON L2A 2S6 p: 905-871-1600 ext. 2536

forterie.ca | zgeorge@forterie.ca





Re: Request for Comments - Committee of Adjustment Hearing - May 15, 2025

From Troy Davidson <TDavidson@forterie.ca>
Date Fri 4/25/2025 1:41 PM
To Carleigh Ricci <CRicci@forterie.ca>

Hi Carleigh,

My Comments are;

<u>247 Ridge Road</u> = This property is in the Mann Drain Watershed Area.

There is also a typo in the 1102 Gilmore = It should be 1011 Gilmore Road North

1011 Gilmore Road North = This property is in the **Frenchman's Creek watershed area**.

Thanks, Troy

Troy Davidson Drainage Superintendent Town of Fort Erie Infrastructure Services 1 Municipal Centre Drive, Fort Erie, ON L2A 2S6 P: 905-871-1600 ext. 2405

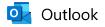
forterie.ca | TDavidson@forterie.ca



From: Carleigh Ricci

Sent: Monday, April 14, 2025 4:21 PM

To: Keegan Gennings; Nadean Reichelt; Taylor Boyle; Jordan Frost; Robert Judd; Yashesh Gandhi; Edward Terry; Aaron Hair; Breanna Antonio; Kimberlyn Smith; Elizabeth Latif; Kathryn Strachan; Jessica Abrahamse; Zachary George; Anamika Dilwaria; Mark Iamarino; Devon Morton; Robin Shugan; Daryl Vander Veen; Mohammad Kamruzzaman; Helie Upadhyay; Jessica Goodings; Christopher Smith; Mark Schmitt; Jayne Nahachewsky; Philip Riley; Abdul Malik; Troy Davidson; Sean Hutton; Darren Kearns; Abby LaForme; andrew.carrigan@canadapost.postescanada.ca; doug.crown@cogeco.com; Mike.embleton; rowcentre@bell.ca; planninganddevelopment@bell.ca; newdevelopment@rci.rogers.com;



Re: Request for Comments - Committee of Adjustment Hearing - May 15, 2025

From Kathryn Strachan <KStrachan@forterie.ca>

Date Mon 4/28/2025 4:20 PM

- To Carleigh Ricci <CRicci@forterie.ca>
- Cc Edward Terry <ETerry@forterie.ca>; Elizabeth Latif <ELatif@forterie.ca>

Hi Carleigh,

Please see the landscape comments below:

0-5866 Neva Road

No Comments

393 Oakwood Ave

No Comments

532 Ridgeway Road

No Comments

913 Centralia Ave

No Comments

179 Garrison Road

Landscaped areas should include amenities for residents, benches, tables etc. Landscape along Garrison should follow the Fort Erie International Gateway – Garrison Road Design Guidelines

247 Ridge Road No Comments

1011 Gilmore Road

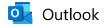
No Comments

Kathryn Strachan

Landscape Architect Intern (MLA, BFA)

Town of Fort Erie

Planning and Development Services 1 Municipal Centre Drive, Fort Erie, ON L2A 2S6 p: 905-871-1600 ext. 2529



RE: NPCA Comments, Request for Comments - Committee of Adjustment Hearing - May 15, 2025

From Kartiki Sharma <ksharma@npca.ca>

Date Mon 4/28/2025 4:32 PM

To Carleigh Ricci <CRicci@forterie.ca>

1 attachment (829 KB)

RE: NPCA Comments, Request for comments - 1011 Gilmore Road, Fort Erie;

External Email Warning: Do not click on any attachment or links/URL in this email unless the sender is reliable.

Good Afternoon Carleigh,

The NPCA has reviewed the CoA Applications for the May 15th, 2025 Hearing and can offer the following comments:

1. 0-5866 Neva Road (ARN 270302001053400), Minor Variance, A13-25 :

Based on the NPCA mapping there is an unmapped floodplain east of the subject property. The application is currently under review by our technical staff to confirm if the subject property is outside the floodplain.

I will provide the NPCA comments for this file as soon as I hear back from our technical staff, apologies for the delay on this file.

2. 393 Oakwood Avenue, Minor Variance, A14-25:

The NPCA has reviewed the Minor Variance Application for the subject property. Based on the NPCA mapping the subject property does not contain and is not impacted by NPCA Regulated Features. Therefore, the NPCA has no objections.

3. 532 Ridgeway Road, Minor Variance, A15-25:

- The minor variance application is to permit Short-Term Rental, dedicated as a permitted use whereas the use is not permitted.
- Based on the NPCA mapping, NPCA notes that the subject property is a NPCA regulated backdune area.
- NPCA notes the confirmation provided in the application:
- That for short term rental the property will not be owner occupied and will be excusive to short term rental.
- No proposed development or site alteration.
- As such, at this time NPCA has no objections to the short-term rental at the subject property as it will not constitute as development or site alteration.
- Please note that any future proposed development on the subject property will require NPCA review and approval along with possible work permits (associated permit fee would apply).

4. 913 Centralia Avenue North, Minor Variance, A16-25

The NPCA has reviewed the Minor Variance Application for the subject property. Based on the NPCA Mapping the subject property does not contain and is not impacted by NPCA Regulated Features.

Therefore, the NPCA has no objections.

5. 179 Garrison Road, Minor Variance File, A17/25

The NPCA has reviewed the Minor Variance Application for the subject property. Based on the NPCA Mapping the subject property does not contain and is not impacted by NPCA Regulated Features. Therefore, the NPCA has no objections.

6. 247 Ridge Road North, Minor Variance, A18-25

The NPCA has reviewed the Minor Variance Application for the subject property. Based on the NPCA Mapping the subject property does not contain and is not impacted by NPCA Regulated Features. Therefore, the NPCA has no objections.

7. 1101 Gilmore Road, Consent, B46-24

Please see the attached email from NPCA on April 10 2025, regarding the comments for 1101 Gilmore Road.

Please let me know if you have any questions.

Kind Regards,

Kartiki Sharma Watershed Planner

Niagara Peninsula Conservation Authority (NPCA) 3350 Merrittville Highway | Unit 9 | Thorold, ON L2V 4Y6

905.788.3135 ext. 278 [www.npca.ca%20]www.npca.ca ksharma@npca.ca

For more information on Permits and Planning please go to the Permits & Planning webpage at <u>https://npca.ca/administration/permits</u>.

For mapping on features regulated by the NPCA please go to our GIS webpage at <u>https://gis-npca-camaps.opendata.arcgis.com/</u> and utilize our Watershed Explorer App or GIS viewer.

To send NPCA staff information regarding a potential violation of Ontario Regulation 41/24 please go to the NPCA Enforcement and Compliance webpage at https://npca.ca/administration/enforcement-compliance.

From: Carleigh Ricci <CRicci@forterie.ca>

Sent: April 14, 2025 4:22 PM

To: Keegan Gennings <KGennings@forterie.ca>; Nadean Reichelt <NReichelt@forterie.ca>; Taylor Boyle <TBoyle@forterie.ca>; Jordan Frost <JFrost@forterie.ca>; Robert Judd <RJudd@forterie.ca>; Yashesh Gandhi <YGandhi@forterie.ca>; Edward Terry <ETerry@forterie.ca>; Aaron Hair <ahair@forterie.ca>; Breanna Antonio <BAntonio@forterie.ca>; Kimberlyn Smith <KSmith@forterie.ca>; Elizabeth Latif <ELatif@forterie.ca>; Kathryn Strachan <KStrachan@forterie.ca>; Jessica Abrahamse <JAbrahamse@forterie.ca>; Zachary George <ZGeorge@forterie.ca>; Anamika Dilwaria <ADilwaria@forterie.ca>; Mark Iamarino <MIamarino@forterie.ca>; Devon Morton <DMorton@forterie.ca>; Robin Shugan <RShugan@forterie.ca>; Daryl Vander Veen <DVanderVeen@forterie.ca>; Jessica Goodings <JGoodings@forterie.ca>; Christopher Smith <CSmith@forterie.ca>;