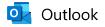
TITLE PAGE FOR 3613 & 3607 East Main Street Consent Application: B50/24



From Mustafa, Sheraz <Sheraz.Mustafa@cnpower.com>

Date Thu 11/28/2024 2:31 PM

To Jayne Nahachewsky <JNahachewsky@forterie.ca>

You don't often get email from sheraz.mustafa@cnpower.com. Learn why this is important

External Email Warning: Do not click on any attachment or links/URL in this email unless the sender is reliable.

Hi Jayne,

CNP has no concerns with below applications.

Regards, Sheraz

From: Jayne Nahachewsky <<u>JNahachewsky@forterie.ca</u>>

Sent: November 28, 2024 1:41 PM

**To:** Cof A updated Circulation Group <<u>cofaupdatedcirculationgroup@forterie.onmicrosoft.com</u>> **Subject:** Committee of Adjustment Applications for consideration at December 19, 2024 Hearing

**WARNING:** This email originated from outside of FortisOntario. Pause and look for any **RED FLAGS** or signs of phishing.

If this is a suspicious email, **before you delete it** use the "Phish Alert Report" in Outlook or log a helpdesk ticket.

Good afternoon,

Please find the links for the circulation packages for the applications submitted for consideration for the December 19, 2024 Hearing below.

MV File A75/24 2034 Jewson Road, Fort Erie

https://filr.forterie.ca:8443/filr/public-link/filedownload/ff8080829350c53f0193735c84845eb5/2155/7422021314745094082/2024-11-27%20Circulation%20Package%20for%202034%20Jewson%20Road.pdf

Consent File B48/24 4924 Sherkston Road, Fort Erie

https://filr.forterie.ca:8443/filr/public-link/filedownload/ff8080829350c53f0193735c84945eb9/2156/7807215620672266656/2024-11-27%20Circulation%20Package%20for%204924%20Sherkston%20Road.pdf https://filr.forterie.ca:8443/filr/public-link/file-

download/ff8080829350c53f0193735c84735eb1/2157/3641506279702021343/Circulation%20Package %20for%2011%20Lewis%20Street%20Fort%20Erie.pdf

#### Consent File B49/24 131 and 135 Gilmore Road, Fort Erie

https://filr.forterie.ca:8443/filr/public-link/filedownload/ff8080829350c53f0193735c84285ea1/2158/7415768828804016518/Circulation%20Package %20for%20131%20and%20135%20Gilmore%20Road.pdf

#### MV File A79/24 1716 Rebecca Street, Fort Erie

https://filr.forterie.ca:8443/filr/public-link/filedownload/ff8080829350c53f0193735c844d5ea9/2159/2247698726197578999/Circulation%20Package %20for%201716%20Rebecca%20Street%2C%20Fort%20Erie.pdf

#### MV File A50/24 2491 Windmill Point East Lane, Fort Erie

https://filr.forterie.ca:8443/filr/public-link/file-

download/ff8080829350c53f0193735c84135e9d/2160/-866340210083441722/Circulation%20Package% 20for%202491%20Windmill%20Point%20East%20Lane.pdf

#### MV File A80/24 2826 Nigh Road, Fort Erie

https://filr.forterie.ca:8443/filr/public-link/filedownload/ff8080829350c53f0193735c84625ead/2161/-729367605985798164/Circulation%20Package% 20for%202826%20Nigh%20Road%20Fort%20Erie.pdf

### Consent File B50/24 3613 and 3607 East Main Street, Fort Erie

https://filr.forterie.ca:8443/filr/public-link/filedownload/ff8080829350c53f0193735c843a5ea5/2162/-4367335364747214056/Circulation%20Package %20for%203613%20and%203607%20East%20Main%20Street.pdf

Please submit all comments by December 10, 2024. If you do not have any comments for the applications or some of the applications, could you please reply, "No comments will be provided".

Kind regards,

# Jayne Nahachewsky

Secretary Treasurer

Committee of Adjustment

### Town of Fort Erie

Planning Department

1 Municipal Centre Drive, Fort Erie, ON L2A 2S6 p: 905-871-1600 ext. 2534

forterie.ca | JNahachewsky@forterie.ca



You're receiving this message because you're a member of the Cof A updated Circulation Group group from TOWN OF FORT ERIE. To take part in this conversation, reply all to this message.

View group files | Leave group | Learn more about Microsoft 365 Groups

This e-mail (including any attachments) may contain confidential, proprietary and privileged information, and unauthorized disclosure or use is prohibited. If you received this e-mail in error, please notify the sender and delete this e-mail from your system



December 10, 2024

VIA EMAIL ONLY

Committee of Adjustment Town of Fort Erie 1 Municipal Centre Drive Fort Erie, ON L2A 2S6

Attention: Jayne Nahachewsky, Secretary Treasurer

#### Subject: Application for Consent, B50/24

3613 & 3607 East Main Street, Fort Erie, Fort Erie ARN 270302002919700 & 270302002919600

To the Committee of Adjustment,

Further to your request for comments for the consent for the above noted property, the Niagara Peninsula Conservation Authority (NPCA) can offer the following.

The NPCA regulates watercourses, flood plains (up to the 100-year flood level), Great Lakes shorelines, hazardous land, valleylands, and wetlands under Ontario Regulation 41/24 of the Conservation Authorities Act. The NPCA Policy Document: Policies for Planning and Development in the Watersheds of the Niagara Peninsula Conservation Authority (NPCA policies) provides direction for managing NPCA regulated features.

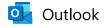
The NPCA has reviewed the NPCA mapping of **ARN 270302002919700 & 270302002919600** and notes that the subject property is not impacted by NPCA Regulated Features. Therefore, the NPCA would have **no objection** to the proposed boundary readjustment of the properties.

I trust the above will be of assistance to you. Please do not hesitate to email should you have any further questions on this matter.

Regards,

Kartiki Sharma

Kartiki Sharma Watershed Planner (905) 788-3135, ext. 278 ksharma@npca.ca



## 3613 & 3607 East Main Street Consent Application: B50/24

From Keegan Gennings <KGennings@forterie.ca>

Date Wed 12/11/2024 4:01 PM

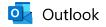
To Jayne Nahachewsky <JNahachewsky@forterie.ca>

Jayne,

A review of the consent application B50/24 has been completed and I have no comments.

Regards,

Keegan Gennings C.B.C.O. Manager of Building and By-Law/ CBO Town of Fort Erie (905)871-1600 ext 2515



From Kimberlyn Smith <KSmith@forterie.ca>Date Tue 12/10/2024 3:15 PMTo Jayne Nahachewsky <JNahachewsky@forterie.ca>

Hi Jayne,

Sorry for the delay. Please see below:

A75/24 2034 Jewson Road - No Comments

B48/24 4924 Sherkston Road - That the owner/applicant, at their own expense, obtains and submits an appraisal for the purposes of payment of cash-in-lieu of parkland dedication, by a qualified appraiser, which is to be based on the fair market value of Part 2, to the satisfaction of the Town; and that the owner/applicant pays to the Town a cash-in-lieu of parkland dedication, which shall be 5% of the appraised value of Part 2.

A16/24 11 Lewis Street - No Comments

B49/24 131 & 135 Gilmore Road - No Comments

A79/24 1716 Rebecca Street - No Comments

A50/24 2491 Windmill Point - No Comments

A80/24 - No Comments

B50/24 3613 and 3607 East Main Street - No Comments

Thank you,

Kimberlyn Smith Junior Community Planner

### **Town of Fort Erie**

Planning & Development Services 1 Municipal Centre Drive, Fort Erie, ON L2A 2S6 p: 905-871-1600 ext. 2508

forterie.ca ksmith@forterie.ca



From: Jayne Nahachewsky <JNahachewsky@forterie.ca>
Sent: November 28, 2024 1:40 PM
To: Cof A updated Circulation Group <cofaupdatedcirculationgroup@forterie.onmicrosoft.com>
Subject: Committee of Adjustment Applications for consideration at December 19, 2024 Hearing

Good afternoon,

Please find the links for the circulation packages for the applications submitted for consideration for the December 19, 2024 Hearing below.

MV File A75/24 2034 Jewson Road, Fort Erie

https://filr.forterie.ca:8443/filr/public-link/filedownload/ff8080829350c53f0193735c84845eb5/2155/7422021314745094082/2024-11-27%20Circulation%20Package%20for%202034%20Jewson%20Road.pdf

#### Consent File B48/24 4924 Sherkston Road, Fort Erie

<u>https://filr.forterie.ca:8443/filr/public-link/file-</u> download/ff8080829350c53f0193735c84945eb9/2156/7807215620672266656/2024-11-27%20Circulation%20Package%20for%204924%20Sherkston%20Road.pdf

MV File A16/24 11 Lewis Street, Fort Erie

<u>https://filr.forterie.ca:8443/filr/public-link/file-</u> download/ff8080829350c53f0193735c84735eb1/2157/3641506279702021343/Circulation%20Package%20for%2 011%20Lewis%20Street%20Fort%20Erie.pdf

#### Consent File B49/24 131 and 135 Gilmore Road, Fort Erie

https://filr.forterie.ca:8443/filr/public-link/filedownload/ff8080829350c53f0193735c84285ea1/2158/7415768828804016518/Circulation%20Package%20for%2 0131%20and%20135%20Gilmore%20Road.pdf

MV File A79/24 1716 Rebecca Street, Fort Erie

<u>https://filr.forterie.ca:8443/filr/public-link/file-</u> download/ff8080829350c53f0193735c844d5ea9/2159/2247698726197578999/Circulation%20Package%20for%2 01716%20Rebecca%20Street%2C%20Fort%20Erie.pdf https://filr.forterie.ca:8443/filr/public-link/file-

download/ff8080829350c53f0193735c84135e9d/2160/-866340210083441722/Circulation%20Package%20for%2 02491%20Windmill%20Point%20East%20Lane.pdf

#### MV File A80/24 2826 Nigh Road, Fort Erie

<u>https://filr.forterie.ca:8443/filr/public-link/file-</u> <u>download/ff8080829350c53f0193735c84625ead/2161/-729367605985798164/Circulation%20Package%20for%2</u> <u>02826%20Nigh%20Road%20Fort%20Erie.pdf</u>

#### Consent File B50/24 3613 and 3607 East Main Street, Fort Erie

https://filr.forterie.ca:8443/filr/public-link/filedownload/ff8080829350c53f0193735c843a5ea5/2162/-4367335364747214056/Circulation%20Package%20for% 203613%20and%203607%20East%20Main%20Street.pdf

Please submit all comments by December 10, 2024. If you do not have any comments for the applications or some of the applications, could you please reply, "No comments will be provided".

Kind regards,

# Jayne Nahachewsky

Secretary Treasurer Committee of Adjustment

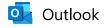
### **Town of Fort Erie**

Planning Department 1 Municipal Centre Drive, Fort Erie, ON L2A 2S6 p: 905-871-1600 ext. 2534

forterie.ca | JNahachewsky@forterie.ca







From Zachary George <ZGeorge@forterie.ca>Date Tue 12/10/2024 2:58 PMTo Jayne Nahachewsky <JNahachewsky@forterie.ca>

Hello,

#### 2034 Jewson

The subject property is located within the Town's Urban Boundary and Natural Heritage system. There are Natural Heritage features present. There is an "other woodland" directly east of the proposed building, and a non provincially significant wetland bordering the property to the north, beside the existing residence. The lands are subject to the Town's tree By-law 33-2024. If any trees are proposed to be removed from the lands, the subsequent removal application must be accompanied by a Tree Protection Plan, an Arborist report (ISA Certified Arborist or per the Town's definition in the By-law) and a Landscape Plan (OALA in good standing).

Based on the drawing provided by the applicant it appears that the proposed garage does not encroach on any natural heritage features.

#### Conditions:

- 1. That the owner/applicant submit an Arborist Report and Tree Preservation Plan prepared by a qualified arborist in accordance with the Town's (Tree) By-law No. 33-2024, as amended, to the satisfaction of the Town.
- 2. That the owner/applicant submit a Landscape Plan prepared by a qualified person, OALA in good standing or equivalent, demonstrating the re-planting using compensation ratios per Table B.1 of (Tree) By-law No. 33-2024, or payment of cash-in-lieu at the prevailing rate, to the satisfaction of the Town.

#### 4924 Sherkston

The subject property is not located within the Town's Urban Boundary but is within Natural Heritage system. There are Natural Heritage features present. There is a regulated wetland at the north end of the property, as well as a wetland buffer from an adjacent property. The lands are subject to the Town's tree By-law 33-2024. If any trees are proposed to be removed from the lands, the subsequent removal application must be accompanied by a Tree Protection Plan, an Arborist report (ISA Certified Arborist or per the Town's definition in the By-law) and a Landscape Plan (OALA in good standing).

Based on the drawing provided by the applicant it appears that the proposed work does not encroach on any natural heritage features.

Conditions:

- 1. That the owner/applicant submit an Arborist Report and Tree Preservation Plan prepared by a qualified arborist in accordance with the Town's (Tree) By-law No. 33-2024, as amended, to the satisfaction of the Town.
- 2. That the owner/applicant submit a Landscape Plan prepared by a qualified person, OALA in good standing or equivalent, demonstrating the re-planting using compensation ratios per Table B.1 of (Tree) By-law No. 33-2024, or payment of cash-in-lieu at the prevailing rate, to the satisfaction of the Town.
- 3. That the Applicant/Owner make payment in the amount of \$1000.00 to the Town of Fort Erie for a boulevard street tree. The Tree will be placed on the road allowance frontage if it is practical to do so, otherwise the tree will be planted elsewhere in the Town to enhance the Tree Canopy Cover.

## 11 Lewis

The subject property is located within the Town's Urban Boundary but not the Natural Heritage system. There are no Natural Heritage features present. The lands are subject to the Town's tree By-law 33-2024. If any trees are proposed to be removed from the lands, the subsequent removal application must be accompanied by a Tree Protection Plan, an Arborist report (ISA Certified Arborist or per the Town's definition in the By-law) and a Landscape Plan (OALA in good standing).

Replacement ratios for any tree removed would be subject to Table B1 in Bylaw 33-2024.

Conditions:

- 1. That the owner/applicant submit an Arborist Report and Tree Preservation Plan prepared by a qualified arborist in accordance with the Town's (Tree) By-law No. 33-2024, as amended, to the satisfaction of the Town.
- 2. That the owner/applicant submit a Landscape Plan prepared by a qualified person, OALA in good standing or equivalent, demonstrating the re-planting using compensation ratios per Table B.1 of (Tree) By-law No. 33-2024, or payment of cash-in-lieu at the prevailing rate, to the satisfaction of the Town.

### 131 and 135 Gilmore

The subject property is located within the Town's Urban Boundary but not the Natural Heritage system. There are no Natural Heritage features present. The lands are subject to the Town's tree By-law 33-2024. If any trees are proposed to be removed from the lands, the subsequent removal application must be accompanied by a Tree Protection Plan, an Arborist report (ISA Certified Arborist or per the Town's definition in the By-law) and a Landscape Plan (OALA in good standing).

There do not appear to be any tree's that will be required for removal however the applicant will be require to confirm this information to waive the conditions.

- 1. That the owner/applicant submit an Arborist Report and Tree Preservation Plan prepared by a qualified arborist in accordance with the Town's (Tree) By-law No. 33-2024, as amended, to the satisfaction of the Town.
- 2. That the owner/applicant submit a Landscape Plan prepared by a qualified person, OALA in good standing or equivalent, demonstrating the re-planting using compensation ratios per Table B.1 of (Tree) By-law No. 33-2024, or payment of cash-in-lieu at the prevailing rate, to the satisfaction of the Town.
- 3. That the Applicant/Owner make payment in the amount of \$1000.00 to the Town of Fort Erie for two boulevard street trees. The Trees will be placed on the road allowance frontage if it is practical

to do so, otherwise the tree will be planted elsewhere in the Town to enhance the Tree Canopy Cover.

# 1716 Rebecca

The subject property is not located within the Town's Urban Boundary but is within Natural Heritage system. There are Natural Heritage features present. There is a small portion of "other woodland" at the west end of the property. The lands are subject to the Town's tree By-law 33-2024. If any trees are proposed to be removed from the lands, the subsequent removal application must be accompanied by a Tree Protection Plan, an Arborist report (ISA Certified Arborist or per the Town's definition in the By-law) and a Landscape Plan (OALA in good standing).

Based on the drawing provided by the applicant it appears that the proposed work is in close proximity to regulated trees. A Tree Protection Plan is requested to ensure the trees are not negatively affected by the proposed work.

### Conditions:

- 1. That the owner/applicant submit an Arborist Report and Tree Preservation Plan prepared by a qualified arborist in accordance with the Town's (Tree) By-law No. 33-2024, as amended, to the satisfaction of the Town.
- 2. That the owner/applicant submit a Landscape Plan prepared by a qualified person, OALA in good standing or equivalent, demonstrating the re-planting using compensation ratios per Table B.1 of (Tree) By-law No. 33-2024, or payment of cash-in-lieu at the prevailing rate, to the satisfaction of the Town.

### 2491 Windmill Point East Lane

The subject property is not located within the Town's Urban Boundary but is within Natural Heritage system. There are Natural Heritage features present. There is a regulated shoreline extent at the southern end of the property. The lands are subject to the Town's tree By-law 33-2024. If any trees are proposed to be removed from the lands, the subsequent removal application must be accompanied by a Tree Protection Plan, an Arborist report (ISA Certified Arborist or per the Town's definition in the By-law) and a Landscape Plan (OALA in good standing).

Based on the application received, it appears that the work has already been done and that this request is retroactive in nature. Therefore, there should be no need for a Tree Protection Plan or EIS.

### 2826 Nigh

The subject property is not located within the Town's Urban Boundary but is within Natural Heritage system. There are Natural Heritage features present. There is an "other woodland" that surrounds the entire property. The lands are subject to the Town's tree By-law 33-2024. If any trees are proposed to be removed from the lands, the subsequent removal application must be accompanied by a Tree Protection Plan, an Arborist report (ISA Certified Arborist or per the Town's definition in the By-law) and a Landscape Plan (OALA in good standing).

Based on the application received, it appears that the work is slated to take place in a very narrow passage that falls in the footprint of the existing structure. Therefore, there should be no need for a Tree Protection Plan or EIS.

#### 3613 and 3607 East Main Street

The subject property is located within the Town's Urban Boundary but not the Natural Heritage system. There are no Natural Heritage features present. The lands are subject to the Town's tree By-law 33-2024. If any trees are proposed to be removed from the lands, the subsequent removal application must be accompanied by a Tree Protection Plan, an Arborist report (ISA Certified Arborist or per the Town's definition in the By-law) and a Landscape Plan (OALA in good standing).

This boundary adjustment is legal and technical in nature, there is not a requirement for a Tree Protection Plan or Landscape Plan, nor will the Town require a boulevard tree.

Sincerely,

Zach George Junior Environmental Planner

Town of Fort Erie Planning and Development Services 1 Municipal Centre Drive, Fort Erie, ON L2A2S6 p: 905-871-1600 ext. 2536

forterie.ca | zqeorqe@forterie.ca

**ooooo** FORfSIT

From: Jayne Nahachewsky <JNahachewsky@forterie.ca>
Sent: Thursday, November 28, 2024 1:40 PM
To: Cof A updated Circulation Group <cofaupdatedcirculationgroup@forterie.onmicrosoft.com>
Subject: Committee of Adjustment Applications for consideration at December 19, 2024 Hearing



From Troy Davidson <TDavidson@forterie.ca> Date Mon 12/9/2024 10:21 AM To Jayne Nahachewsky <JNahachewsky@forterie.ca>

Hi Jayne,

See comments below.

Thanks

Troy Davidson Drainage Superintendent Town of Fort Erie Infrastructure Services 1 Municipal Centre Drive, Fort Erie, ON L2A 2S6 P: 905-871-1600 ext. 2405

forterie.ca | TDavidson@forterie.ca



From: Jayne Nahachewsky <JNahachewsky@forterie.ca> Sent: November 28, 2024 1:40 PM To: Cof A updated Circulation Group <cofaupdatedcirculationgroup@forterie.onmicrosoft.com> Subject: Committee of Adjustment Applications for consideration at December 19, 2024 Hearing

Good afternoon,

Please find the links for the circulation packages for the applications submitted for consideration for the December 19, 2024 Hearing below.

MV File A75/24 2034 Jewson Road, Fort Erie - Municipal Drain = Nigh Road Water Shed

httDay//file factoria an: 8/1/2/file/Dublia link/file

download/110000029550055101957550048456557155/1422021514745094062/2024-il-

Consent File B48/24 4924 Sherkston Road, Fort Erie - Municipal Drains = Schooley Drain - East Side Property, Beaver Creek South Trib - East Side of Property, Baer Drain - West Side of Property

https://filmforterie.co.0443/filr/public link/file

Conversional/11000002333005310133735664345605721507780721502007220005072024-11-024//200/mail.org/with 0Parekare 2020/or 204924203hctkston 220Road.odf

MV File A16/24 11 Lewis Street, Fort Erie - Municipal Drains = None

https://filmforterieroar8412/film/public-link/file-

Consent File B49/24 131 and 135 Gilmore Road, Fort Erie - Municipal Drains = None for Both Properties

https://filefortorio.co.9442/file/oublic-link/file-

Commised/#2020829350c53f0193735c84265ca1/2158/7415768828804016518/Circulation:%20Package\*%20for%2 21214/20cad1/20135%20Gilmme%20Rendodf

MV File A79/24 1716 Rebecca Street, Fort Erie - Municipal Drains = None

https://filefostoria.co/0442/file/oublic-link/file-

Commerce////00002222220002510129795001145009/2159/2247690726197570929/Sinculation/X20Package/X20Ion/X2 09/10//20Rebeccn/X20Street/X20Fort/X20Eric.pdf

MV File A50/24 2491 Windmill Point East Lane, Fort Erie - Municipal Drains = None

abite with the factoria and 43/file/public link/file

@emmicad/ff0000023350c55f0193755c64135c9d/2168/\_866340210083441722/@irealation%20Package%20for%b @a401%20//iiii.dimill%20Paint%20Package%20for%b

MV File A80/24 2826 Nigh Road, Fort Erie - Municipal Drains = None

download/ff/9980828958-53/0193795-84625-ad/2161/-729367685985798164/Girculation/

102026%20Nigle%20Road%20Font%20Eric.pd6

Consent File B50/24 3613 and 3607 East Main Street, Fort Erie - Municipal Drains = Black Creek Drain - Both Properties

<u>https://fileforteria.co.9443/filr/public.link/fila-</u> Genutload/ffS080829958c53f0199795c843a5ca5/2162/\_4367935364747214056/Circulation%20Pack<u>age%20for</u>% 202542%20\_mul%202507%205\_t942014\_i=%2025

Please submit all comments by December 10, 2024. If you do not have any comments for the applications or some of the applications, could you please reply, "No comments will be provided".



From Kathryn Strachan <KStrachan@forterie.ca>

Date Tue 12/10/2024 4:27 PM

To Jayne Nahachewsky <JNahachewsky@forterie.ca>

Hi Jayne,

I have no comments on the Dec 19th COA packages.

Kind regards, Kathryn

Kathryn Strachan Landscape Architect Intern (MLA, BFA)

Town of Fort Erie Planning and Development Services 1 Municipal Centre Drive, Fort Erie, ON L2A2S6 p: 905-871-1600 ext. 2529

forterie.ca \_kstrachan@forterie.ca\_



	in a state		
-2.5			